

| SITE ID: AP-6B-A-ECKERT ST-A&B                        |  |                                       |    |  |  |  |  |
|---|--|---------------------------------------|----|--|--|--|--|
| SITE ID: AP-0B-A-EUNERT ST-A&B                        |  |                                       |    |  |  |  |  |
| CATEGORY 1 - ECKERT ST                                | CATEGORY 1 - ECKERT ST                   |                                       | 50 |  |  |  |  |
| ANTICIPATED AADT, VEH / DAY (2016)                    | NA                                       | NA ANTICIPATED SADT, VEH / DAY (2019) |    |  |  |  |  |
| NOTE: TRAFFIC DATA IS SOURCED FROM CITY OF CHILLIWACK |  |                                       |    |  |  |  |  |
| TCP NUMBER 01-13:                                     |  | 13283-S6-M002-HS-PLN-0370             |    |  |  |  |  |
| DURATION OF WORK                                      | LONG                                     |                                       |    |  |  |  |  |
| RISK ASSESSMENT REVISION                              | SEE APPENDIX F                           |                                       |    |  |  |  |  |
| OVERLAPPING STRATEGY DOCUMENT                         | OVERLAPPING WORK ZONE PROCEDURE DOCUMENT |                                       |    |  |  |  |  |
|   | (01-13283-SG-M002-GN-PRO-0001 R0)        |                                       |    |  |  |  |  |

| DYNAMIC MESSAGE SIGN SEQUENCE* |                 |          |                 |                 |  |  |
|--------------------------------|-----------------|----------|-----------------|-----------------|--|--|
| CYCLE 1                        |                 |          | CYCLE 2         |                 |  |  |
| PHASE 1 (3 SEC)                | PHASE 2 (3 SEC) |          | PHASE 1 (3 SEC) | PHASE 2 (3 SEC) |  |  |
| CONSTRUCTION                   | PREPARE         | >REPEAT> | CONSTRUCTION    | PREPARE         |  |  |
| ZONE                           | ТО              |          | ZONE            | ТО              |  |  |
| AHEAD                          | STOP            |          | AHEAD           | STOP            |  |  |

<sup>\*</sup>PDMS MESSAGE MAY BE MODIFIED PER SITE CONDITIONS

## **GENERAL NOTES:**

- PIPELINE AND ACCESS LOCATIONS TO BE CONFIRMED ON SITE BY THE CONTRACTOR. TRAFFIC CONTROL MEASURES SHALL BE LAID OUT FROM THE EDGE OF THE ACCESS.
- ALL SIGNS SHALL MEET BC MINISTRY OF TRANSPORTATION AND INFRASTRUCTURE (BC MOTI) SPECIFICATIONS FOR STANDARD HIGHWAY SIGN MATERIALS, FABRICATION, SUPPLY, INSTALLATION AND MAINTENANCE. CONTRACTOR IS TO NOTIFY THE TRAFFIC ENGINEER IF TRAFFIC CONTROL MEASURES OVERLAP WITH ADJACENT ACCESS MANAGEMENT PLAN.
- CONTRACTOR TO COVER ALL EXISTING CONFLICTING REGULATORY SIGNS WHEN THIS TRAFFIC CONTROL LAYOUT IS IMPLEMENTED AND
- CONTRACTOR TO PLACE SIGNS SUCH THAT DRIVEWAY ACCESSES AND ROAD CROSSINGS ARE NOT IMPACTED.
- FOR CONSTRUCTION TIMING AND DURATION. REFER TO THE PERMIT OF THIS LOCATION. THE KEY WORK ACTIVITIES WILL INCLUDE. BUT NOT LIMITED TO, EQUIPMENT MOBILIZATION, MATERIAL STAGING, PIPELINE AND PUMP STATION CONSTRUCTION AND EQUIPMENT DEMOBILIZATION. REFER TO THE TRAFFIC AND ACCESS CONTROL MANAGEMENT PLAN (TACMP) FOR GENERAL RESTRICTIONS, SPECIAL EVENTS, AND OTHER CONDITIONS ASSOCIATED WITH EACH SITE.
- THE CONSTRUCTION TRAFFIC WILL COMPOSE OF TRUCKS HAULING EQUIPMENT AND MATERIALS AS WELL AS CREW TRANSPORT TO ACCESS TO/FROM THE WORKS. THE ESTIMATED VOLUME (REFER TO PERMIT) MAY RESULT IN MINOR REDUCTION OF SPEED UP TO 30km/h, AND OR TEMPORARY STOPPING WITH AVERAGE DELAY LESS THAN 5 MINUTES, AND NO LONGER THAN 15 MINUTES.
- THE SPEED USED FOR THE TRAFFIC CONTROL MEASURES IS AS PROVIDED BY THE CONTRACTOR. CONTRACTOR TO CONFIRM ON SITE.
- IN TIMES OF MINIMAL ACTIVITY AT ANY PERMANENT ACCESS, ADVANCE WARNING TRUCK TURNING (W-317) SIGNS AND OTHER SUPPLEMENTAL SIGNS AS REQUIRED BY THE MINISTRY REPRESENTATIVE ARE TO BE ERECTED ON EITHER SIDE OF THE ACCESS IN ACCORDANCE WITH THE LATEST VERSION OF THE MINISTRY OF TRANSPORTATION AND INFRASTRUCTURE MANUAL OF STANDARD TRAFFIC SIGNS AND PAVEMENT MARKINGS, AND IN COMPLIANCE WITH ACCESS MANAGEMENT PLANS SPECIFIC TO EACH LOCATION, AS ACCEPTED BY THE MINISTRY.
- IN TIMES OF MINIMAL ACTIVITY AT ANY TEMPORARY ACCESS, ADVANCE CONSTRUCTION TRUCK TURNING (W-172) SIGNS AND OTHER SUPPLEMENTAL SIGNS AS REQUIRED BY THE DESIGNATED DISTRICT OFFICIAL ARE TO BE ERECTED ON EITHER SIDE OF THE ACCESS IN ACCORDANCE WITH THE LATEST VERSION OF THE MINISTRY OF TRANSPORTATION AND INFRASTRUCTURE MANUAL OF STANDARD TRAFFIC SIGNS AND PAVEMENT MARKINGS, AND IN COMPLIANCE WITH ACCESS MANAGEMENT PLANS SPECIFIC TO EACH LOCATION, AS ACCEPTED BY THE MINISTRY.
- CONTRACTOR IS RESPONSIBLE FOR PLACING CONSTRUCTION WARNING SIGNS (C-018-1A, C-029) ALONG ALL SIDE STREET APPROACHES WITHIN THE CONSTRUCTION SIGNAGE LIMITS OF THE ACCESS, AS NEEDED.
- THIS TRAFFIC CONTROL SETUP IS TO BE USED DURING DAYLIGHT HOURS. FOR NIGHT OPERATIONS OR TRAFFIC CONTROL SETUP IN THE HOURS OF DARKNESS AS PER THE HOURS OF THE APPROVED PERMIT/H1080, THE FOLLOWING IS REQUIRED TO CONFORM WITH THE MINISTRY'S REQUIREMENTS PER THE BC MOTI TRAFFIC MANAGEMENT MANUAL FOR WORK ON ROADWAYS (TMM):
- a) OVERHEAD LIGHTING SHALL BE USED TO ILLUMINATE THE WORK ACTIVITY AREA, EQUIPMENT CROSSINGS, AND OTHER POTENTIALLY
- b) TCP APPAREL AND EQUIPMENT SHALL COMPLY WITH THE TMM REQUIREMENTS (INCLUDING ILLUMINATED BATONS).
- c) TMM RETROREFLECTIVE STANDARDS AND INSPECTION REQUIREMENTS FOR ALL TRAFFIC CONTROL DEVICES MUST BE MET.
- d) ALL THE DETAILS AND PROCEDURES ASSOCIATED WITH AUTOMATED FLAGGER ASSISTED DEVICE (AFAD) SHALL BE COMPLIANT WITH SECTION 407 OF THE TMM 2020.
- e) THE AFAD SHALL BE ILLUMINATED WITH OVERHEAD LIGHTING AS PER TMM SECTION 4.7.2 AND 7.9.
- CONTRACTOR TO RESTORE THE ROAD TO ORIGINAL CONDITION AFTER PIPELINE CONSTRUCTION.
- APPENDIX F OF TRAFFIC CONTROL PLAN DETAILS: A) RISK ASSESSMENT, B) AFAD (AUTOMATED FLAGGER ASSISTED DEVICE) AND TCP REQUIREMENTS AND OPERATIONS PER WORKSAFE BC PART 18 OHSR, C) THE ENVIRONMENTAL TRAFFIC RISKS SPECIFIC TO THIS SITE.
- 14. SIGHT DISTANCE SPECIFIC TO THE SITE IS DETAILED UNDER DRIVER SIGHT DISTANCES 2.1 SITE FACTORS (RISK ASSESSMENT) AND IN APPENDIX F.
- THERE WILL NOT BE ANY STORAGE OF MATERIALS WITHIN THE ROADWAY IN THE CLEAR ZONE (UNLESS APPROVED BY EOR) THAT IMPEDE THE SIGHT LINES AT THE ACCESS POINT.
- WHEN TWO OR MORE ACTIVE ACCESS POINTS ARE IN CLOSE PROXIMITY TO EACH OTHER, THE SIGN SET UP AND TRAFFIC CONTROL WILL COMPLY WITH OVERLAPPING TRAFFIC CONTROL STRATEGY AS PER SECTION 2.5 WORK ZONES IN CLOSE PROXIMITY IDENTIFIED.
- THE CONTENT OF THIS DRAWING REPRESENTS INFORMATION GATHERED AT THE TIME OF ITS DEVELOPMENT. THE WORK ZONE WILL BE REVIEWED AT THE TIME OF IMPLEMENTATION AND, IF THERE ARE SIGNIFICANT CHANGES OR ITEMS NOT CONSIDERED PROPERLY, THE DRAWING AND THE HAZARD ASSESSMENT WILL BE UPDATED ACCORDINGLY.

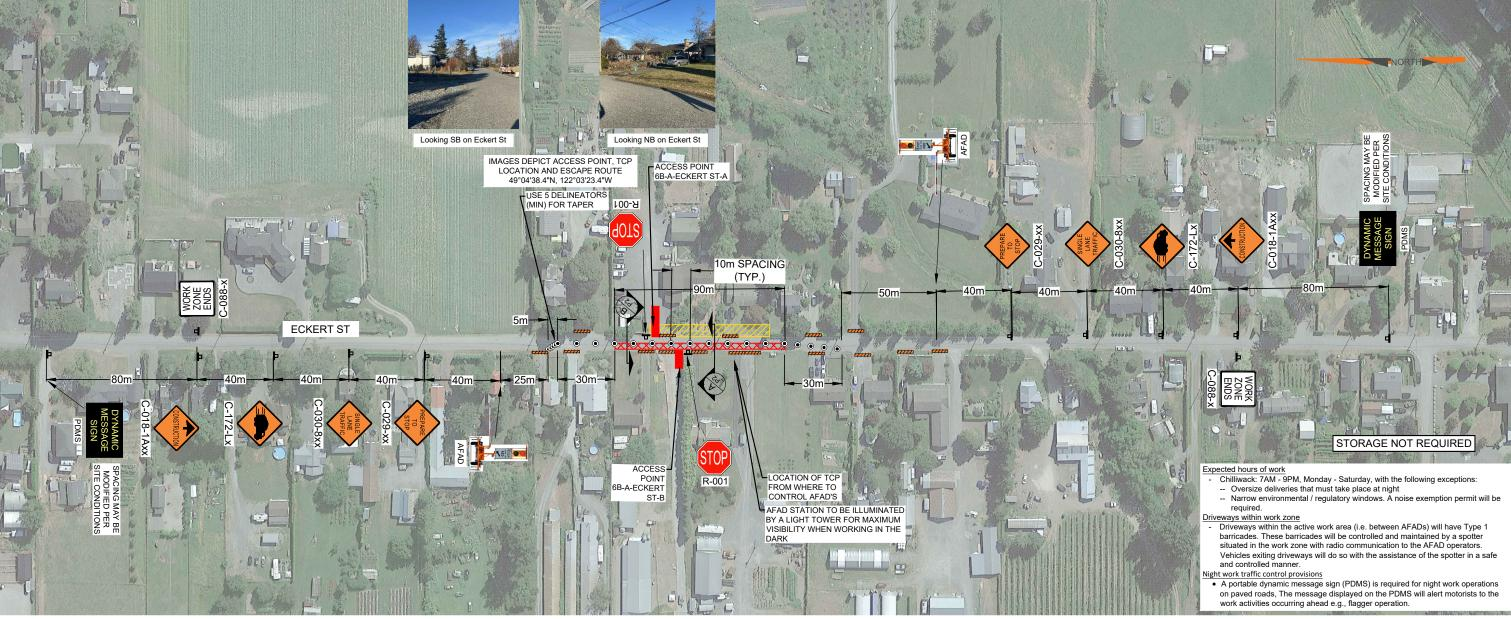
| LIST OF DRAWINGS   |   |  |  |  |  |
|--------------------|---|--|--|--|--|
| NO.                | TITLE                                   |  |  |  |  |
| 6B-A-ECKERT-A&B_P1 | TRAFFIC CONTROL LAYOUT PLAN COVER SHEET |  |  |  |  |
| 6B-A-ECKERT-A&B_P2 | TRAFFIC CONTROL LAYOUT PLAN             |  |  |  |  |

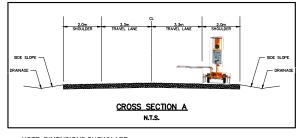
| PERMIT TO PRACTICE WATT CONSULTING GROUP LTD | SEAL: | REVISIONS                   | SCALE:                              |                   | 2.00415      |                                  | TI     |   |
|--|-------|-----------------------------|-------------------------------------|-------------------|--------------|----------------------------------|--------|---|
|  |       | 0 ISSUED FOR IMPLEMENTATION | ISSUED FOR IMPLEMENTATION JAN 12-23 |                   | NOT TO SCALE |                                  |        |   |
|  |       | 1 ISSUED FOR IMPLEMENTATION | JAN 13-23                           | DESIGNED:         | DRAWN:       | CHECKED:                         | APRVD: | 1 |
| SIGNATURE                                    |       | 2 ISSUED FOR IMPLEMENTATION | JAN 17-23                           | PN                | PN           | KM                               | KM     |   |
|  |       | 3                           |                                     | DESIGN VEHICLE:   |              | DESIGN SPEED:                    |        | 1 |
| DATE   |       | 4                           |                                     |                   |              | 50k                              | km/h   |   |
|  |       | 5                           |                                     | PROJECT N         | O:           | DRAWING NO:                      |        | 1 |
| PERMIT NUMBER: 1001432                       |       | 6                           |                                     | 3431.B01<br>DATE: |              | 6B-A-ECKERT-A&B-SLAT_P REVISION: |        | 4 |
| ENGINEERS & GEOSCIENTISTS                    |       | 7                           |                                     |                   |              |                                  |        | ] |
| BRITISH COLUMBIA                             |       | 8                           |                                     | JAN 1             | 2, 2023      |                                  | 2      |   |

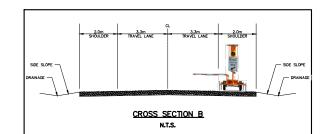




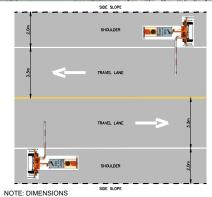
Calgary, Edmonton, Lloydminster, Okanagan, Vancouver, Victoria WATTCONSULTINGGROUP.COM







NOTE: DIMENSIONS SHOWN ARE



PLAN VIEW

PERMIT TO PRACTICE WATT CONSULTING GROUP LTD

SHOWN ON PLAN

VIEWS ARE SITE SPECIFIC

SIGNATURE

DATE

PERMIT NUMBER: 1001432

**ENGINEERS & GEOSCIENTISTS BRITISH COLUMBIA** 

|   | REVISIONS                 |           | 0                    | 25m 50 | )m                    | 100m   | Т |
|---|---------------------------|-----------|----------------------|--------|-----------------------|--------|---|
| 0 | ISSUED FOR IMPLEMENTATION | JAN 12-23 |                      | 1:2,   | 000                   |        |   |
| 1 | ISSUED FOR IMPLEMENTATION | JAN 13-23 | DESIGNED:            | DRAWN: | CHECKED:              | APRVD: |   |
| 2 | ISSUED FOR IMPLEMENTATION | JAN 17-23 | PN                   | PN     | KM                    | KM     |   |
| 3 |                           |           | PROJECT NO: 3431.B01 |        | DESIGN SPEED:         |        |   |
| 4 |                           |           |                      |        | 50km/h                |        |   |
| 5 |                           |           |                      |        | DRAWING NO:           |        |   |
| 6 |                           |           |                      |        | 6B-A-ECKERT-A&B-SLAT_ |        |   |
| 7 |                           |           | DATE:                |        | REVISION:             |        |   |
| 8 |                           |           | JAN 12, 2023         |        | 2                     |        |   |

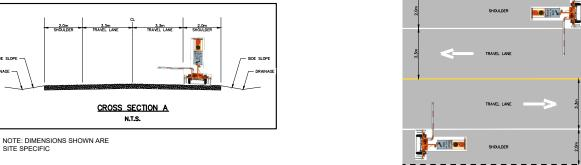
## LEGEND: d SIGN MARKER AUTOMATED FLAGGER ASSISTANCE DEVICE (AFAD) TCP CONTROL LOCATION ACCESS (6B-A-ECKERT ST-A&B) XXXX WORK ZONE

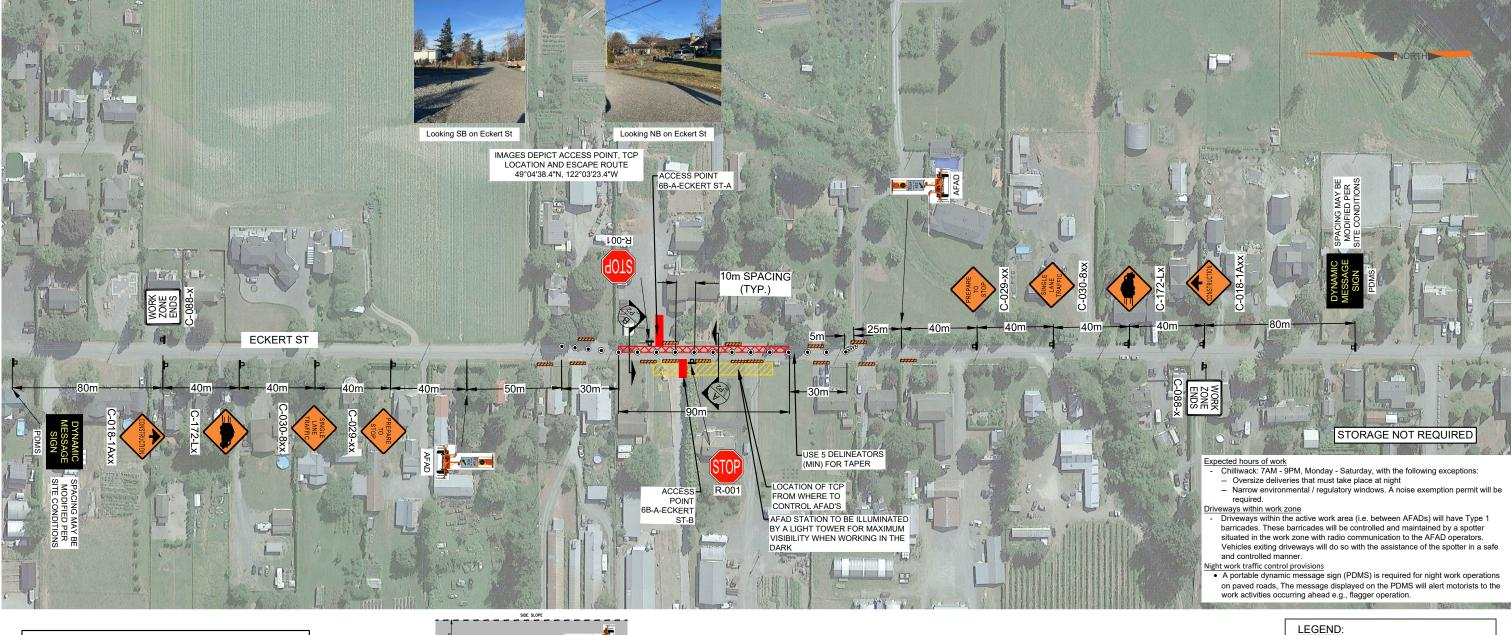
TYPE 1 BARRICADE

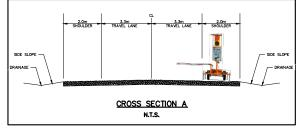
TRAFFIC CONTROL LAYOUT AP 6B-A-ECKERT ST-A&B-SLAT **BPLP TMEP SPREAD 6B** 



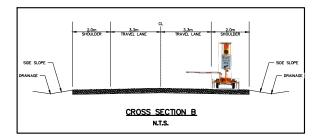
Calgary, Edmonton, Lloydminster, Okanagan, Vancouver, Victoria WATTCONSULTINGGROUP.COM



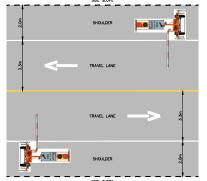




NOTE: DIMENSIONS SHOWN ARE



NOTE: DIMENSIONS SHOWN ARE



NOTE: DIMENSIONS SHOWN ON PLAN PLAN VIEW VIEWS ARE SITE SPECIFIC

| DEDMIT TO DDA OTICE                                 | SEAL: |   | REVISIONS                 |           |   |  |  |
|---|-------|---|---------------------------|-----------|---|--|--|
| PERMIT TO PRACTICE WATT CONSULTING GROUP LTD        |       | 0 | ISSUED FOR IMPLEMENTATION | JAN 12-23 | 1 |  |  |
|   | İ     | 1 | ISSUED FOR IMPLEMENTATION | JAN 13-23 | Ī |  |  |
| SIGNATURE   |       | 2 | ISSUED FOR IMPLEMENTATION | JAN 17-23 |   |  |  |
|   |       | 3 |                           |           |   |  |  |
| DATE  |       | 4 |                           |           | 1 |  |  |
| DEDMIT NUMBER: 1001122                              |       | 5 |                           |           |   |  |  |
| PERMIT NUMBER: 1001432<br>ENGINEERS & GEOSCIENTISTS |       | 6 |                           |           |   |  |  |
|   |       | 7 |                           |           |   |  |  |
| BRITISH COLUMBIA                                    |       | 8 |                           |           |   |  |  |

## d SIGN MARKER AUTOMATED FLAGGER ASSISTANCE DEVICE (AFAD) TCP CONTROL LOCATION ACCESS (6B-A-ECKERT ST-A&B) XXXX WORK ZONE TYPE 1 BARRICADE

## TRAFFIC CONTROL LAYOUT AP 6B-A-ECKERT ST-A&B-SLAT **BPLP TMEP SPREAD 6B**



DESIGNED: DRAWN:

3431.B01

JAN 12, 2023

PN

PΝ

PROJECT NO:

DATE:

DESIGN VEHICLE:

CHECKED: APRVD:

50km/h

6B-A-ECKERT-A&B-SLAT P3

KM

KM

DESIGN SPEED:

DRAWING NO:

Calgary, Edmonton, Lloydminster, Okanagan, Vancouver, Victoria WATTCONSULTINGGROUP.COM